Western States One-Stop Shop for Rural Traveler Information

Research on Clarus System Data

Doug Galarus and David Veneziano
Western Transportation Institute – Montana State University

Sean Campbell

Caltrans Division of Research and Innovation

Ian Turnbull
Caltrans District 2



Broad Agency Announcement No. DTFH61-10-R-00015

- Posted by FHWA on March 15, 2010
- Proposals Due April 14, 2010

• The goal of this Broad Agency Announcement (BAA) is to support research and scientific study on the use of Clarus System data to improve surface transportation weather management/operations, create innovative interfaces, and/or develop new applications including weather-responsive traffic management tools. The FHWA anticipates making up to seven (7) awards, but reserves the right to make more or fewer than seven (7) awards.

WTI Proposal

- Proposal Submitted on Time
- Included signed letters of support from WSRTC member states: California, Oregon, Washington and Nevada
- GOAL: Expand the One-Stop-Shop Prototype to Cover all of California, Oregon, Washington and Nevada
 - ... to address the shortcomings of current (multi-state) webbased weather information sources for travelers (and DOT personnel) ...
- Project awarded on 9/24/2010

Tasks and Deliverables

Contract Start = 9/24/2010 Actual Star	t = 11	= 11/1/2010				End=9/23/2011							
projec mont		2	3	4	5	6	7	8	9	1	1 1	1 2	
System Concept													
Concept Report	D												
Requirements													
Technical Memorandum – Requirements		D											
Design and Development													
Technical Memorandum – System Design				D									
Technical Memorandum – System Documentation								D					
Completed System								D					
User Guide								D					
Evaluation/User Survey													
Survey Instrument									D				
Final Report												D	



Duration = 12 months Amount of Award = \$79,995

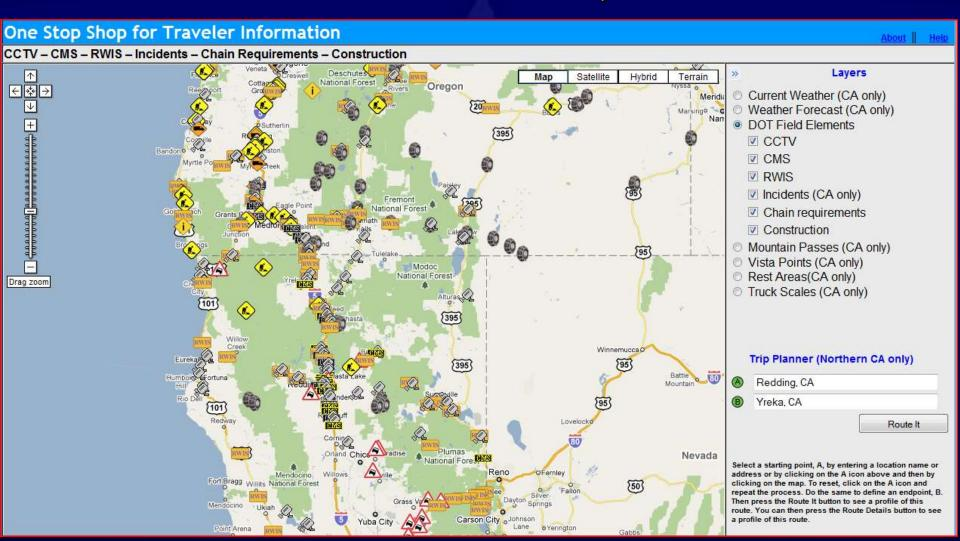
Data Sources

Source	Dataset	Known Coverage/ Availability
Clarus	ESS Sensor Data	CA, OR, NV, WA
MADIS and Mesowest	Other Weather Sensor Data	CA, OR, NV, WA
NOAA - NWS	National Digital Forecast Database (NDFD)	CA, OR, NV, WA
NOAA - NWS	Weather Warnings, Alerts, Advisories, Special Weather Statements	CA, OR, NV, WA
USGS	Elevation Data	CA, OR, NV, WA
State DOTs	CCTV Images	CA, OR, WA
State DOTs	Chain Requirements	CA, OR
State DOTs	Incidents	CA
State DOTs	Construction	CA, OR
State DOTs	Other Points of Interest: , Vista Points, Rest Areas, Truck Scales	CA

A look at the OSS Phase 1 Prototype:

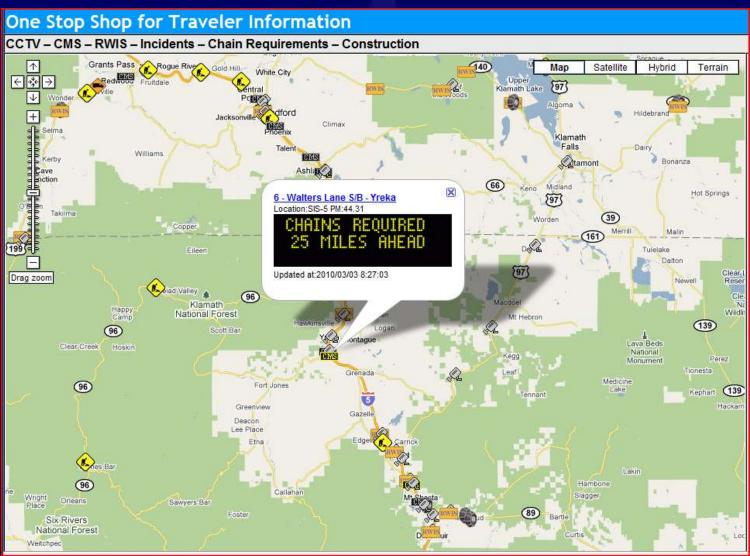


OSS – March 3rd, 2010



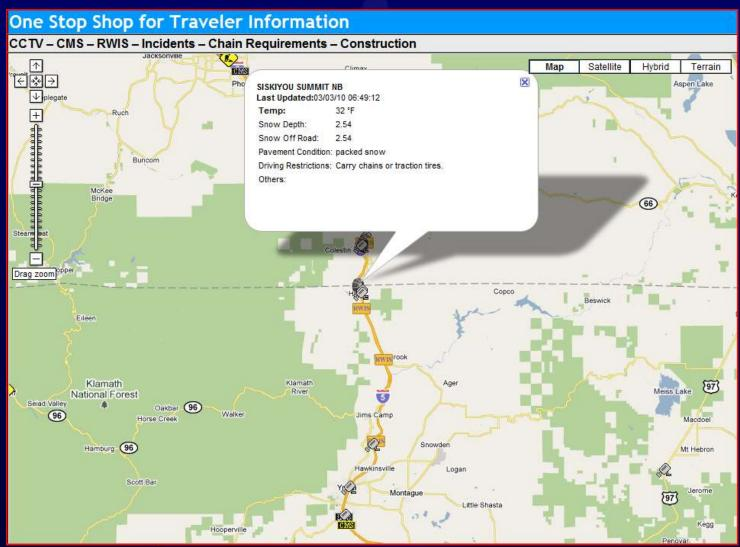


CMS Message



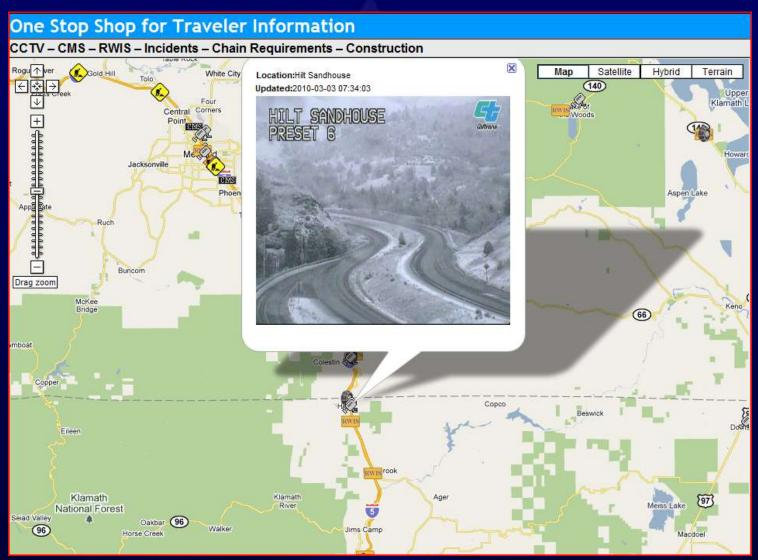


Chain Requirement



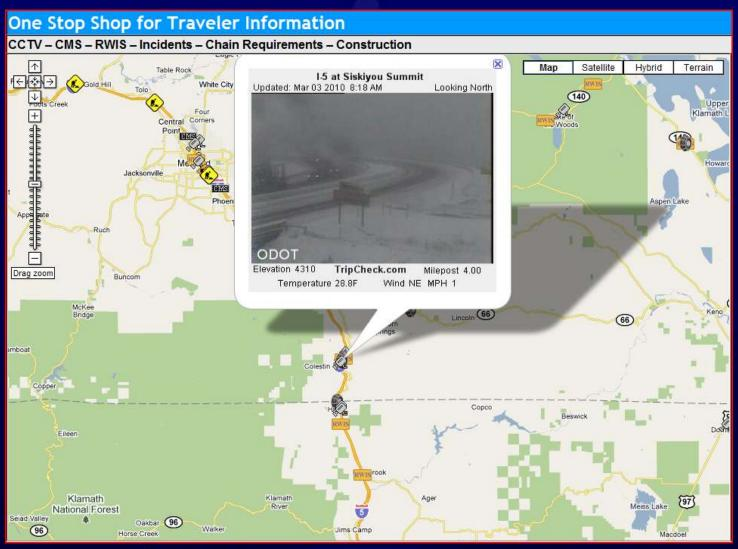


Caltrans D2 CCTV



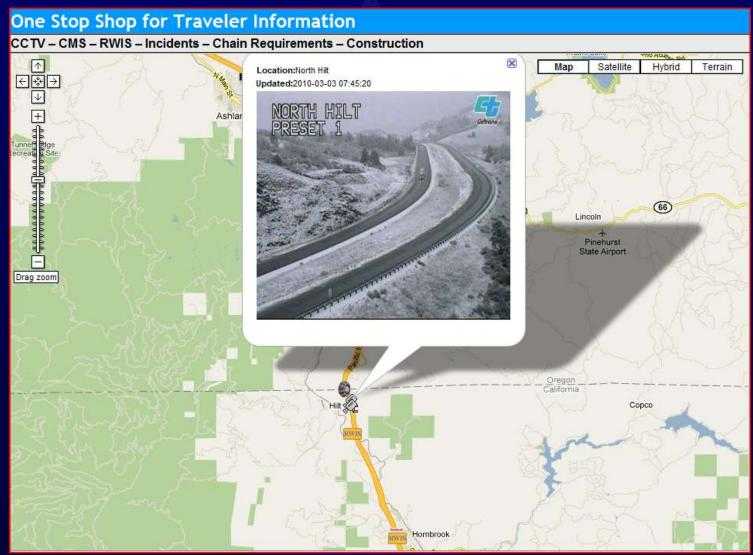


ODOT CCTV



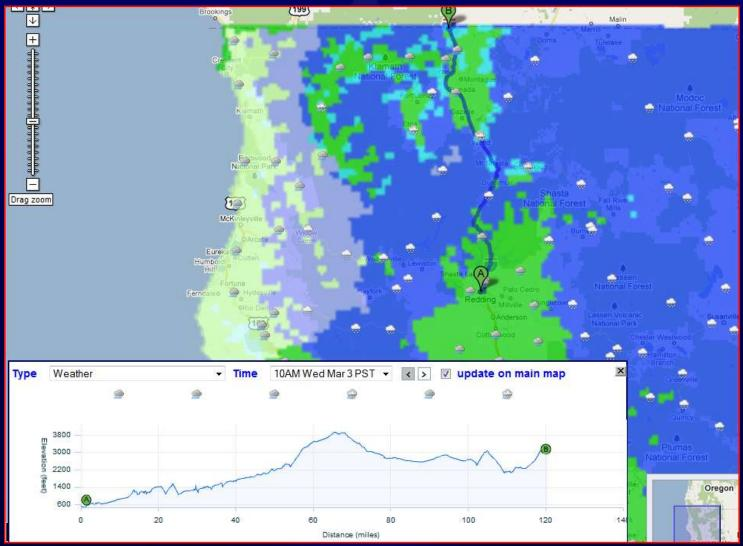


Caltrans D2 CCTV



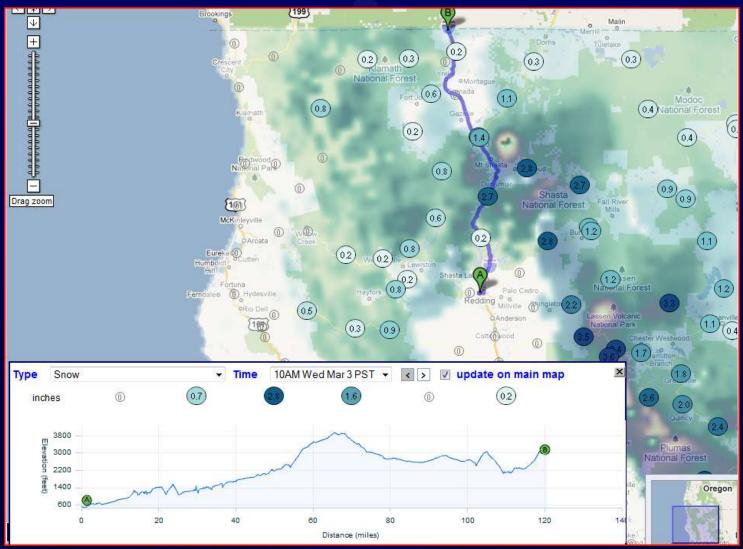


Route Planner – Weather Forecast



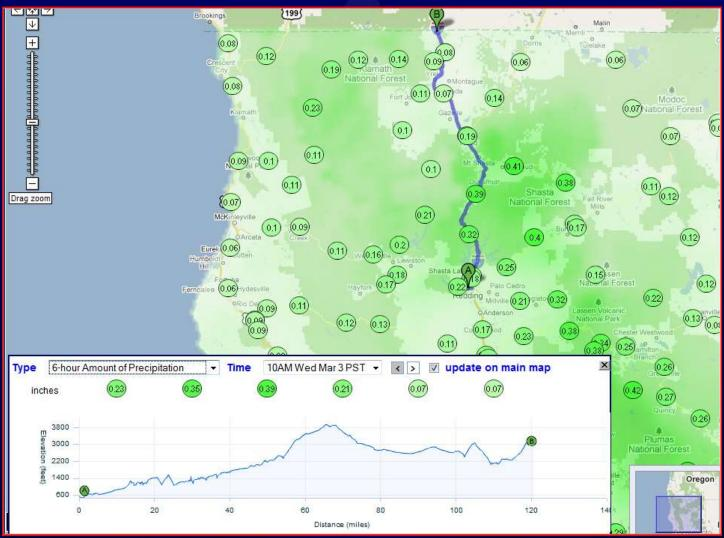


Route Planner – Forecast Snow Amount



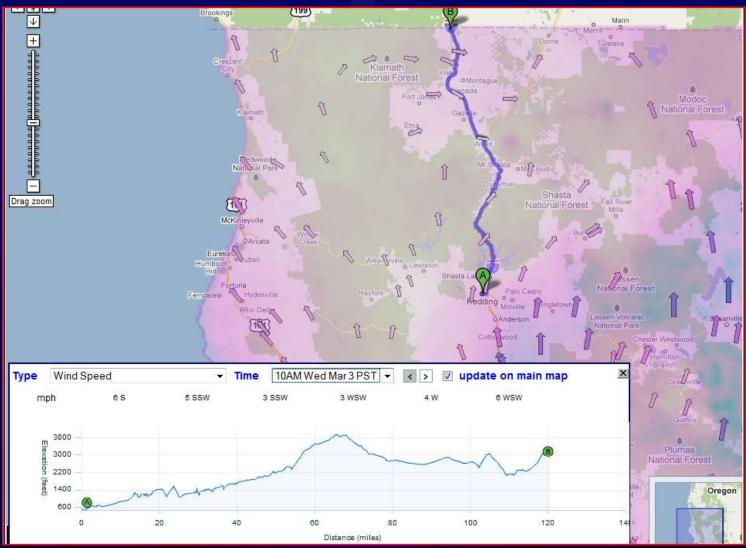


Route Planner - Forecast Precipitation



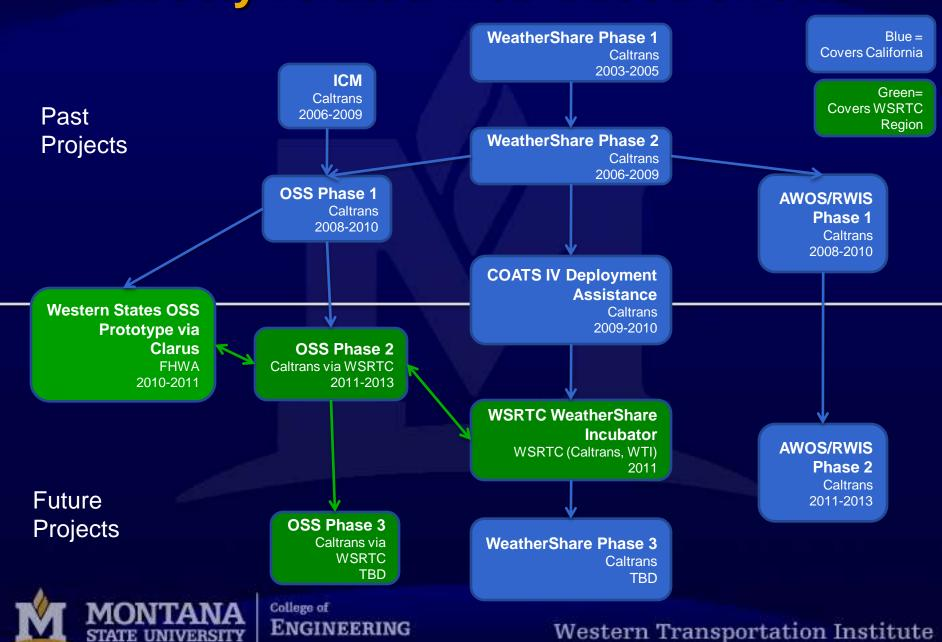


Route Planner – Wind Forecast

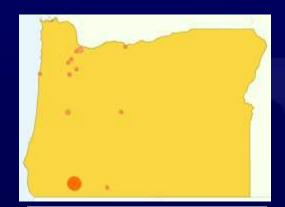




Closely related web-based efforts

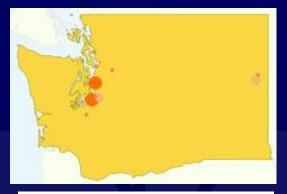


Existing Sites: Combined Usage 5/1/2010 – 11/3/2010



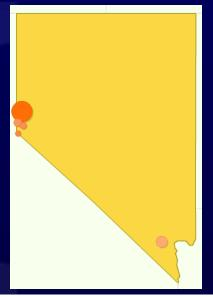
This state sent 45 visits via 12 cities

Note: These sites have been advertised very little outside Caltrans and don't provide coverage beyond California and Oregon (in part), so the use outside California is a surprise. Further, these numbers cover a time period with generally good weather ...



This state sent 16 visits via 10 cities





This state sent 26 visits via 5 cities

This state sent 1,537 visits via 87 cities



Links

http://oss.weathershare.org/

http://www.westernstates.org/Projects/OSS/

http://www.westernstates.org/ (includes links to related rural projects)

Discussion



